Form No. 10-306 (Rev. 10-74)

UNITED STATES DEPARTMENT OF THE INTERIOR NATIONAL PARK SERVICE

NATIONAL REGISTER OF HISTORIC PLACES INVENTORY -- NOMINATION FORM

FOR NPS U	CEANIX	87.5 ICUA DANK	
		한 경험, 영상, 소송 안전 문법	
- G. M.A.M.C. A.M.	소중요즘 이 집은 영감을 얻었다.	승규는 것 같은 것 같아요.	
0.040404080000	영양양 산 동안 문화장은 가격하는 것	ふきんちゃく さいじょうい	이 가슴 가슴 가슴 물을 물을 물을 들었다.
- 19. C. S.	1 8 4 1 A A 47	MA	
RECEIVED	JAN 2 9 19	{}{1}	
INCUCIVEU	ALL A A IN	***	연합이 지하는 것 사람이 많을 것
	금 밖에서 전철감하는 이 수학	Section 2 March 199	Sec. Sec. Sec. 3
		the grad back of	M. COM
Additional and the second	이야 한 것이 같은 것이 없는 것이 없다.	S. S	9 (ggn)
DATE ENTE	:0cn	- らい とく名返る おしい	1 . A . A . A
	-114	March March 1	

FOR FEDERAL PROPERTIES

SEE INSTRUCTIONS IN HOW TO COMPLETE NATIONAL REGISTER FORMS TYPE ALL ENTRIES -- COMPLETE APPLICABLE SECTIONS

1 NAME

HISTORIC

PETERS VALLEY HISTORIC DISTRICT

AND/OR COMMON

STREET & NUMBER	Road, and Kuhn	Roads, Upack Center mic	NOT FOR PUBLICATION	ICT
		VICINITY OF 13t		
state New Jerse		CODE 34	COUNTY	CODE 037
CLASSIFIC			Sussex	057
CATEGORY	OWNERSHIP	STATUS	PRES	ENTUSE
XDISTRICT	_XPUBLIC		AGRICULTURE	MUSEUM
BUILDING(S)	PRIVATE	UNOCCUPIED	COMMERCIAL	XPARK
STRUCTURE	BOTH	WORK IN PROGRESS	XEDUCATIONAL	XPRIVATE RESIDEN
SITE	PUBLIC ACQUISITION	ACCESSIBLE	ENTERTAINMENT	RELIGIOUS
OBJECT	IN PROCESS	XYES: RESTRICTED	GOVERNMENT	SCIENTIFIC
	BEING CONSIDERED	YES: UNRESTRICTED		TRANSPORTATION
		NO	MILITARY	XOTHER NON- profit c
AGENCY				village
REGIONAL HEADQUAI		IONAL PARK SERV	ICE	
STREET & NUMBER		-		
STREET & NUMBER	143 So	uth Third Stree		
STREET & NUMBER			STATE	
CITY, TOWN	Philadelphia	VICINITY OF	STATE	ania 19106.
CITY, TOWN		VICINITY OF	STATE	ania 19106
CITY. TOWN	Philadelphia OF LEGAL DESCR	VICINITY OF	STATE	ania 19106.
CITY, TOWN	Philadelphia OF LEGAL DESCR	VICINITY OF	STATE	ania 19106.
CITY. TOWN	Philadelphia OF LEGAL DESCR	VICINITY OF	STATE	ania 19106.
CITY, TOWN LOCATION COURTHOUSE, REGISTRY OF DEEDS, E	Philadelphia OF LEGAL DESCR	VICINITY OF	STATE	ania 19106.
CITY, TOWN LOCATION COURTHOUSE, REGISTRY OF DEEDS, E STREET & NUMBER CITY, TOWN	Philadelphia OF LEGAL DESCR	VICINITY OF	state Pennsylv	
CITY. TOWN LOCATION COURTHOUSE. REGISTRY OF DEEDS, E STREET & NUMBER CITY. TOWN	Philadelphia — OF LEGAL DESCR TC Hall of Reco	vicinity of IPTION ords	state Pennsylv state	
CITY. TOWN LOCATION COURTHOUSE. REGISTRY OF DEEDS, E STREET & NUMBER CITY. TOWN REPRESEN TITLE	Philadelphia OF LEGAL DESCR Hall of Reco Newton TATION IN EXIST	VICINITY OF IPTION ords ING SURVEYS	state Pennsylv state New Jers	
CITY. TOWN LOCATION COURTHOUSE. REGISTRY OF DEEDS, E STREET & NUMBER CITY. TOWN REPRESEN TITLE Classi	Philadelphia OF LEGAL DESCR TC Hall of Reco Newton	VICINITY OF IPTION ords ING SURVEYS	state Pennsylv state New Jers	
CITY. TOWN COURTHOUSE. REGISTRY OF DEEDS, E STREET & NUMBER CITY. TOWN REPRESEN TITLE C1:assi DATE April,	Philadelphia OF LEGAL DESCR TC Hall of Reco Newton TATION IN EXIST fied Structure Fi	VICINITY OF IPTION ords ING SURVEYS Leld Inventory	state Pennsylv state New Jers	ey
CITY. TOWN LOCATION COURTHOUSE, REGISTRY OF DEEDS, E STREET & NUMBER CITY. TOWN REPRESEN TITLE C1:assi DATE	Philadelphia OF LEGAL DESCR TC Hall of Reco Newton TATION IN EXIST fied Structure Fi	VICINITY OF IPTION ords ING SURVEYS Leld Inventory <u>X</u> FEDERAL	STATE Pennsylv STATE New Jers Reports	ey
CITY. TOWN COURTHOUSE. REGISTRY OF DEEDS, E STREET & NUMBER CITY. TOWN REPRESEN TITLE Classi DATE April, DEPOSITORY FOR SURVEY RECORDS CITY. TOWN	Philadelphia OF LEGAL DESCR TC Hall of Reco Newton TATION IN EXIST fied Structure Fi 1976	VICINITY OF IPTION ords ING SURVEYS Leld Inventory <u>X</u> FEDERAL	STATE Pennsylv STATE New Jers Reports	ey

7 DESCRIPTION

CONDITION

__EXCELLENT __XGOOD __FAIR __DETERIORATED __RUINS __UNEXPOSED UNALTERED

CHECK ONE

_XORIGINAL SITE __MOVED DATE____

DESCRIBE THE PRESENT AND ORIGINAL (IF KNOWN) PHYSICAL APPEARANCE

The Peters Valley Historic District consists of a group of about twenty buildings - houses, barns, a store, a church and graveyard, and several outbuildings - clustered around the intersection of four country roads in Sandyston Township, Sussex County, New Jersey, approximately 3.1 miles north of Walpack Center. The village is situated at the head of the Flat Brook Valley, proper, near the intersection of the Big and Little Flat Brooks. Its location has played an important part in its historical develop-South of the settlement, the Flat Brook runs through a ment. narrow valley between the Kittatinny Ridge on the east, and a smaller ridge on the west known as Pompey's Ridge, which separates the valley from that of the Delaware River. To the southeast, Culver's Gap pierces the Kittatinny Ridge and leads to the interior of New Jersey. To the north, along the Little Flat Brook, several small depressions give access to the Delaware River at Dingman's Ferry Pennsylvania and Montague, New Jersey.

At first glance, Peters Valley seems to differ very little, if at all, from any of the half dozen or so other small settlements (Millbrook, Flatbrookville, Walpack Center, Layton, Hainesville and Montague) into whose class it falls - that of the small, nineteenth century rural service center - which dot the New Jersey Minisink section of the Upper Delaware Valley. On closer inspection, it displays a subtly greater architectural variety then any of the others. Peters Valley has a muted air of sophistication about it that can only be partly explained by its current use (see below). In the dozen or so important buildings in the village, which span virtually the length of the nineteenth century in their construction dates, each of the century's popular architectural styles makes its appearance, rendered in the homegrown materials and vernacular adaptations that were available everywhere in a backcountry society. This bringing together of cosmopolitan styles and local adaptations is indicative of an unusual degree of penetration of worldly consciousness into a village society. Τt sets Peters Valley apart from its neighbors.

The village currently houses the Peters Valley Craftsmen, a cooperative program run by a group of persons practicing a variety of hand and tool crafts, and the National Park Service, which administers the site as part of the Delaware Water Gap National

AN 28

PERIOD	AR	REAS OF SIGNIFICANCE CH	IECK AND JUSTIFY BELOW	
PREHISTORIC 1400-1499 1500-1599 1600-1699 1700-1799 X1800-1899 X1900-	ARCHEOLOGY-PREHISTORIC ARCHEOLOGY-HISTORIC AGRICULTURE XARCHITECTURE ART COMMERCE COMMUNICATIONS	COMMUNITY PLANNING CONSERVATION ECONOMICS EDUCATION ENGINEERING XEXPLORATION/SETTLEMENT INDUSTRY INVENTION	LANDSCAPE ARCHITECTURE LAW LITERATURE MILITARY MUSIC PHILOSOPHY POLITICS/GOVERNMENT	RELIGION SCIENCE SCULPTURE SOCIAL/HUMANITARIAN THEATER TRANSPORTATION OTHER (SPECIEY)

SPECIFIC DATES

BUILDER/ARCHITECT

STATEMENT OF SIGNIFICANCE

8 SIGNIFICANCE

The village of Peters Valley owes its existence, as well as its persistent, if unspectacular vitality, to its strategic location at the head of the main stem of the Flat Brook Valley (see Description). At this place, the fixedness of geography combined with the changing needs of society, and its technological means of meeting them, to give the settlement a slightly larger and more complex role than those of the other service centers in the region. In the process, they rewarded it with a somewhat longer active life expectancy than the others, and endowed it with the unusual diversity of building types and architectural styles that is its most distinguishing characteristic, and the source of its enduring historic significance.

"The Corners", or "Hensfoot Corners", as the site has continued to be known locally, despite its alternating designation by cartographers, bureaucrats and Postmasters General (Peters Valley, Bevans, and then Peters Valley again), has always been accessible from a variety of directions. As a result, in addition to serving the small ring of adjacent farms usual to the rural service center, it has lain in the path of travellers going north and south through the Flat Brook Valley, and east and west between the Delaware River and the interior of New Jersey, through nearby Culver's Gap.

The cultural influences that these outsiders carried with them, like so much invisible baggage, have affected the growth and development of Peters Valley in ways that can be perceived even today. Perhaps no building better symbolizes the complexity of the village's roles, and the internal diversity those roles must have fostered, than the so-called "Old Dutch Reformed Church", which, in the course of its century-and-a-half transition between the essentially local roles of a house of worship and a private residence, also served as a tavern, a hotel, and a dance hall. In each of the latter functions it would have brought strangers together with residents of Peters Valley, and in the process facilitated a constant exchange of ideas, techniques, perceptions and values, as well as material goods.

9 MAJOR BIBLIOGRAPHICAL REFERENCES Dodd, John B. <u>Classified Structure Field Inventory Repo</u>	
$f_{11} m \alpha \alpha = \frac{46}{10} + \frac{10}{10} + \frac$	rts. Struc-
Dodd, John B. <u>Classified Structure Field Inventory Repo</u> tures #64, 104, 104-A, 104-1,2,3,4,5,7,8,9,10,13,1 19. April, 1976.	, 10, 17, 10, 10,
Souder, Norman M. <u>Historic Structures Report, Part 1:</u> Data Section on Historic Buildings in the DWGNRA.	1967. pp.
Snell, James P. (Compiler) History of Sussex and Warre Jorsey, Philadelphia, Everts & Peck, 1881, pp. 423	n Counties, New
IDGEOGRAPHICAL DATA APPEACE NOT VERIFIED ITTU N	NT VEDICIEN
ACREAGE OF NOMINATED PROPERTY 202 AURICAUL INTERCEMENT UTM REFERENCES	OT VERIFIED
A 1 8 5 1,26,20 4,5607,80 B 1.8 51 26,60 4,5 ZONE EASTING NORTHING ZONE EASTING NOR	16_031710
ZONE EASTING NORTHING ZONE EASTING NOR C 8 5 1 2 5 8 0 4 5 59 87 0 D	
VERBAL BOUNDANT DESCRIPTION	
(See continuation sheet)	
	- · ·
LIST ALL STATES AND COUNTIES FOR PROPERTIES OVERLAPPING STATE OR COUNTY B	OUNDARIES
STATE CODE COUNTY	CODE
STATE CODE COUNTY	CODE
II FORM PREPARED BY)
NAME/TITLE Wayne K. Bodle, Park Technician	
ORGANIZATION DATE	n (
National Park Service 4/22/77 STREET & NUMBER TELEPHONE	• • • • • • • • • • • • • • • • • • •
Delaware Water Gap National Recreation Area	
	· · ·
Bushkill Pennsylva	nia
T 11 + + +	nia
Bushkill Pennsylva 2 CERTIFICATION OF NOMINATION STATE HISTORIC PRESERVATION OFFICER RECOMMENDATION	nia
Bushkill Pennsylva CERTIFICATION OF NOMINATION STATE HISTORIC PRESERVATION OFFICER RECOMMENDATION YES NONONE Fully	Wilsin
Bushkill Pennsylva CERTIFICATION OF NOMINATION STATE HISTORIC PRESERVATION OFFICER RECOMMENDATION YES NO	TION OFFICER SIGNATURE rtifying that the State
Bushkill Pennsylva CERTIFICATION OF NOMINATION STATE HISTORIC PRESERVATION OFFICER RECOMMENDATION YES NO	TION OFFICER SIGNATURE rtifying that the State
Bushkill Pennsylva CERTIFICATION OF NOMINATION STATE HISTORIC PRESERVATION OFFICER RECOMMENDATION YES NO	TION OFFICER SIGNATURE rtifying that the State Review Board and to
Bushkill Pennsylva CERTIFICATION OF NOMINATION STATE HISTORIC PRESERVATION OFFICER RECOMMENDATION YES NO	TION OFFICER SIGNATURE rtifying that the State
Bushkill Pennsylva 12 CERTIFICATION OF NOMINATION STATE HISTORIC PRESERVATION OFFICER RECOMMENDATION YES NO NONE Opensylva Opensylva NONE YES NO NONE STATE HISTORIC PRESERVATION OFFICER RECOMMENDATION YES NO NONE YES NO NONE STATE HISTORIC PRESERVATION OFFICER RECOMMENDATION YES NO NO NONE YES NO NONE STATE HISTORIC PRESERVATION OFFICER RECOMMENDATION YES NO NO NONE YES NO NO NONE YES NO NO NONE Historic Preservation Officer has been allowed 90 days in which to present the nomination to the State evaluate its significance. The evaluated level of significance is National Assistant Dical. FEDERAL REPRESENTATIVE SIGNATURE Yes Notional Assistant Director, Cultural Resources DATE VIAN FOR NP	TION OFFICER SIGNATURE rtifying that the State Review Board and to
Bushkill Pennsylva 12 CERTIFICATION OF NOMINATION STATE HISTORIC PRESERVATION OFFICER RECOMMENDATION YES NO	TION OFFICER SIGNATURE rtifying that the State Review Board and to 3 0 1980
Bushkill Pennsylva 12 CERTIFICATION OF NOMINATION STATE HISTORIC PRESERVATION OFFICER RECOMMENDATION YES NO NONE Opensylva Opensylva NONE YES NO NONE STATE HISTORIC PRESERVATION OFFICER RECOMMENDATION YES NO NONE YES NO NONE STATE HISTORIC PRESERVATION OFFICER RECOMMENDATION YES NO NO NONE YES NO NONE STATE HISTORIC PRESERVATION OFFICER RECOMMENDATION YES NO NO NONE YES NO NO NONE YES NO NO NONE Historic Preservation Officer has been allowed 90 days in which to present the nomination to the State evaluate its significance. The evaluated level of significance is National Assistant Dical. FEDERAL REPRESENTATIVE SIGNATURE Yes Notional Assistant Director, Cultural Resources DATE VIAN FOR NP	TION OFFICER SIGNATURE rtifying that the State Review Board and to

į

FOR NPS USE ONLY

NATIONAL REGISTER OF HISTORIC PLACES INVENTORY -- NOMINATION FORM

RECEIVED JAN 2 9 1980 FEE 2 9 1980

1

DATE ENTERED

CONTINUATION SHEET

ITEM NUMBER 6 PAGE

Historic Structures Report, Part 1: Architectural Data Section on Historic Buildings in the Delaware Water Gap National Recreation Area. 1967, Federal. Delaware Water Gap National Recreation Area Headquarters, Bushkill, Pennsylvania. CONTINUATION SHEET

UNITED STATES DEPARTMENT OF THE INTERIOR NATIONAL PARK SERVICE

FOR NPS U	SE ON	ILY			
RECEIVED	JAN	29	1980	2.3	(Fri
DATE ENTE	RED				

NATIONAL REGISTER OF HISTORIC PLACES INVENTORY -- NOMINATION FORM

ITEM NUMBER 7 PAGE 2

Recreation Area. This project serves the dual purposes of maintaining the architectural and historic integrity of the area, and keeping alive many of the skills which were carried on in the historic village, and associated with its development.

The structures and sites which contribute significantly to the historic integrity of the district include:

- 1. The <u>Peters Valley Store</u>: ca. 1840's. 2 story, stone gable end building. Patterned slate roof, late 19th century wooden porch and door. Loading door opening above porch recently glazed with plate glass. Low, 1 story concrete addition and loading ramp at the rear. Used as a display gallery and sales outlet for crafts village.
- 2. The <u>Old Dutch Reformed Church</u>: ca 1825. 2 story cut fieldstone. Radically altered throughout its history to serve its many uses: church, school, tavern, hotel, dance hall. Originally 1½ stories. Converted into a residence ca 1950. Stuccoed on upper floor.
- 3. The <u>Doremus House</u>: ca. late 19th century. 2 story gable facade house. Standing stone foundation, patterned slate roof, fashionable Victorian details, especially on the porch. Possibly built on the foundation of an earlier building. Serves as offices for crafts village.
- 4. The <u>McVoy House</u>: ca. 1850. 2 story clapboard, molded cornice & frieze. Original siding and cornerboards. Used as a residence.
- 5. The Angermann House: ca. 1840. 1½ story cottage, remodelled in late 19th century. Front and side porch added. Numerous interior details remain, such as wide floor boards, stairwell panelling and chair rails. Residence.

2

FOR NPS USE ONLY

RECEIVED JAN 2 9 1980

2

N 2 9 1980 FEE 2 9 1980

NATIONAL REGISTER OF HISTORIC PLACES INVENTORY -- NOMINATION FORM

DATE ENTERED

CONTINUATION SHEET

ITEM NUMBER 7 PAGE

- 6. The <u>Greek Revival House</u>: ca 1845. 3 bays, pedimented gable facade. Main floor gallery formed by enclosed second floor projection. Four boxed, panelled piers support massive square pillars. Detailing is not carried through on sides and rear. Interior has lavish details, including wide ceilings, massive doors.
- 7. The <u>Dutch Reformed Church</u>: ca. 1838. 3 bays, gable end facade, clapboard structure. Patterned slate roof. Interior has second floor gallery on three sides. Set at edge of village, surrounded on three sides by a large, landscaped graveyard.
- 8. The <u>Valley Brook Farm</u>: House, ca. 1860's. 2 story, five bay clapboard structure. Remodelled throughout its lifetime. Hewn timber frame barn on a stone foundation. Stone spring house, extensively altered. Complex on southern end of town, beyond Dutch Reformed Church, toward Walpack Center.
- 9. The <u>Upper Treible House</u>: ca. mid-19th century. 2 story, clapboard house. Surrounded on two sides by a partly open, partly enclosed porch. Extensive, non-compatible alterations throughout. Interior completely disorganized. Set on hilltop north of village. Used as dormitory and dining hall for crafts village.
- 10. The Lower Treible House: ca. 1900 Small, plain, 2 story frame house. Good example of turn of century country building technique. Decorative front porch posts, and small square stair window in side, rotated to diagonal position, distinguish the house. Residence.
- 11. The <u>Mitchell House</u>: Possibly ca. early 19th century. ca. 1860 changes and 20th century additions. Small, extended frame farmhouse. Victorian details throughout exterior. Rectangular bay window on facade. Classic Revival interior details.

FOR NPS U	SE ON	LY	· .		
RECEIVED	JAN	29	1980 FEB	2 9 1980	

NATIONAL REGISTER OF HISTORIC PLACES INVENTORY -- NOMINATION FORM

DATE ENTERED

PAGE

7

2

CONTINUATION SHEET ITEM NUMBER

- 12. The <u>Robert Stoll House</u>: ca. 1812. Modest, 1¹/₂ story cottage. Thoroughly modernized, ca. 1960's, with addition of shed dormers to roof, removal of interior trim, and insertion of large sliding glass door in rear stone wall.
- 13. The <u>Hilltop Farm</u>: House ca. late 18th, early 19th centuries, with many additions. Barn ca. 19th century cottage and guest house, ca. mid-20th century. A cluster of building which have all been extensively altered, both during late farm use, and for crafts village purposes. Serves later use well, but adds only marginally to historic scene. On hill, .2 miles NE of village center.

In addition to these historic structures, Peters Valley also contains several modern buildings, both residential and otherwise. While these buildings add nothing to the historic integrity of the scene, neither do they significantly detract from it, being proportionately few in number, and generally inconspicuous. The functional utility which they offer to the village in its current, and any conceivable future uses, more than outweigh their status as technical intrusions.

FOR NPS USE ONLY

RECEIVED JAN 2 9 1980

3

FFE 2 9 1980

NATIONAL REGISTER OF HISTORIC PLACES INVENTORY -- NOMINATION FORM

			TE		

CONTINUATION SHEET

ITEM NUMBER 8 PAGE

By the architectural remains, we can infer that the course of the village's development was to some extent shaped by these intangible imports. The "Greek Revival House" is perhaps the most striking example of a style that can only have found its way into rural Northwestern New Jersey through an awareness of external developments unusual in a rural service center. The incompleteness of the detailing on the sides and rear of the building illustrate the unfamiliarity of the builders with the full implications of the styles they were using, but their awareness of the styles is the more impressive fact. The Greek Revival house, enough of a curiosity in Peters Valley, would be a wholly ludicrous element in neighboring Walpack Center, where a more splendid isolation prevailed throughout the nineteenth century and well into the twentieth, largely as a result of its more remote position in the center of a long, narrow valley. What makes the house plausible in Peters Valley, rescuing it from outright folly, and investing it with a touch of whimsicality, is the context: Its location among other buildings which combine elements of diverse cosmopolitan styles with enduring measures of country carpenter practicality.

The Doremus House, across the "Corners", is another good example of the prevalence of rustic eclecticism in Peters Valley. The treatment of the porchwork and the windows shows the restrained sophistication which could be achieved with Victorian woodcut details, delicately applied to an essentially practical shape: The two story, gable facade village house.

In other instances, it is not necessary to fit a structure into a uniform stylistic tradition to appreciate this eclecticism. The significant incidence of a diversity of details within a single house over a period of decades, rather than between adjacent buildings, is a good example of this phenomenon. The Mitchell House partakes of two historically separated traditions; Classic revivalism on the interior, and a muted Victorianism on the outside.

FOR NPS U	SE ONI	Y					
RECEIVED	JAN	29	1980	FFR	29	080	
DATE ENTE	RED					SACA-	

3

NATIONAL REGISTER OF HISTORIC PLACES INVENTORY -- NOMINATION FORM

CONTINUATION SHEET

ITEM NUMBER 8 PAGE

Ultimately, the isolated fact that the residents of one rural center - in this case, Peters Valley - lived in architecturally diverse, and, from a cosmopolitan point of view, "interesting" structures, while their neighbors three miles down the road in Walpack lived in sturdy, but repetitively plain ones, matters very little. What is important, for the purpose of understanding the history of the region as a whole, is the implication contained in the fact. The fact of architectural diversity in Peters Valley testifies to the presumed existence of social complexity in that community. Likewise, the juxtaposition of settlements that are plain and fancy, uniform and diverse, simple and complex, makes the same kind of statement on a regional scale.

It is easy for the uninquiring eye, or the unreflective imagination, to see nothing but sameness in the profusion of little settlements which dot the Upper Delaware Valley, and from the sameness to infer simpleness. Peters Valley insists to the contrary. Its architectural accomplishments are not, perhaps, to the purist's tastes. Its most elegant details are just that; details, applied to frames of an essentially ordinary quality. But the result is an elegant simpleness which betrays an enduring, if low-keyed, sophistication. The spiritual forbears of the Peters Valley Craftsmen left an architectural record which reveals them to have been rich and complicated people. In their somewhat homespun, and none too dogmatic fashion, they showed a deep concern for the quality of the environment which they built and inhabited. As their inheritors, we can do no less.

3

Form No. 10-300a (Rev. 10-74) UNITED STATES DEPARTMENT OF THE INTERIOR NATIONAL PARK SERVICE

CONTINUATION SHEET

FOR NPS U	SE ONL	Y				
RECEIVED	JAN	29	1980 FFB	2.9	19 9 6)	
DATE ENTE	RED					

NATIONAL REGISTER OF HISTORIC PLACES INVENTORY -- NOMINATION FORM

ITEM NUMBER 10 PAGE 4

The Peters Valley Historic District is located on United States Army Corps of Engineers TIL Tracts #8404-1,2, 8405, 8406, 8407, 8408, 8409, 8413-1, 8413-2, 8414, 8415, 8416, 8417, 8418, 8427-C, 8428, 8429, 8430, 8431, 8432, and 8433. These tracts include a total of 263.06 acres. The district includes all of tracts 8405, 8406, 8407, 8408, 8409, 8413-2, 8414, 8415, 8416, 8417, 8418, 8427-C, 8428, 8429, 8430, 8431, 8432, and 8433, which include a total of 40.16 acres, and parts of tract 8404-1, 8404-2, and 8413-1, which include a total of 222.90 acres.

The boundary of the Historic District begins at Point A, on the southern edge of the right of way of Kuhn Road, where that right of way intersects with the tract boundary line between tracts 8413-2 and 8411-4, as shown on the accompanying Army Corps of Engineers tract map. From this point, the boundary extends to the southeast following the above-mentioned tract line for approximately 320' to Point B, where the tract line intersects with the tract boundary line between tracts 8411-4 and 8400-1. From this point, the boundary continues along the first mentioned tract line for approximately 180' to Point C. From this point, the boundary turns to the south and extends for approximately 120' along the same tract line to Point D. From this point, the boundary turns to the east/southeast and extends, along the tractline for approximately 400' to Point E. From this point, the boundary turns to the southeast and extends along the tract line for approximately 700' to Point F. From this point, the boundary turns to the east/southeast and extends, across tract 8404-1 and Sandyston-Haney's Mill Road to Point G, on the eastern edge of the right of way of Sandyston-Haney's Mill Road, where the right of way intersects with the boundary line between Tocks Island Lake Project and the Delaware Water Gap National Recreation Area, labeled on the Army Corps of Engineers tract DWGNRA 26.50 AC. From this point, the boundary turns map

T.I.L.P. 78.20 AC.

to the northeast and extends along the above-mentioned line for approximately 760' to Point H, where the above mentioned line intersects with the Project Reservation boundary line, shown on the above mentioned tract map by _____ _ _ _ _ _ _ From this Form No. 10-300a (Rev. 10-74) UNITED STATES DEPARTMENT OF THE INTERIOR NATIONAL PARK SERVICE

NATIONAL REGISTER OF HISTORIC PLACES INVENTORY -- NOMINATION FORM

FOR NPS US	SE ONL	Y			
RECEIVED	JAN	2 9	1980	<u> </u>	
DATE ENTE	RED			 	~(-)

CONTINUATION SHEET

ITEM NUMBER 10 PAGE 4

point, the boundary extends along the Project Reservation line in a generally north/northwesterly direction for approximately 1690' to Point I. on the eastern edge of the right of tract line between tracts 8413-1 and 8414-1 intersect with Walpack Road. From this point, the boundary turns to the west and extends across the Walpack Road and tract #8413-1 for approximately 520' to Point J, at the point of a sharp angle in the tract line between tracts 8413-1 and 8420-2. From this point, the boundary turns to the northwest and extends along this track line for approximately 450' to Point K, at the intersection of tract lines between tract 8413-1, 8412-2, 8419-2, and 8420-2. From this point, the boundary turns to the southwest and extends along the tract line between tracts 8413-1 and 8412-2, for approximately 720' to Point L, on the southern edge of the right of way of Kuhn Road, northeast of Point A. From this point, the boundary turns to the southwest and extends along the above-mentioned right of way for approximately 80' back to Point A.

NATIONAL REGISTER OF HISTORIC PLACES INVENTORY -- NOMINATION FORM

FOR NPS USE ONLY

RECEIVED JAN 2 9 1980

DATE ENTERED

- 7

FER 2.9 (980)

CONTINUATION SHEET

ITEM NUMBER

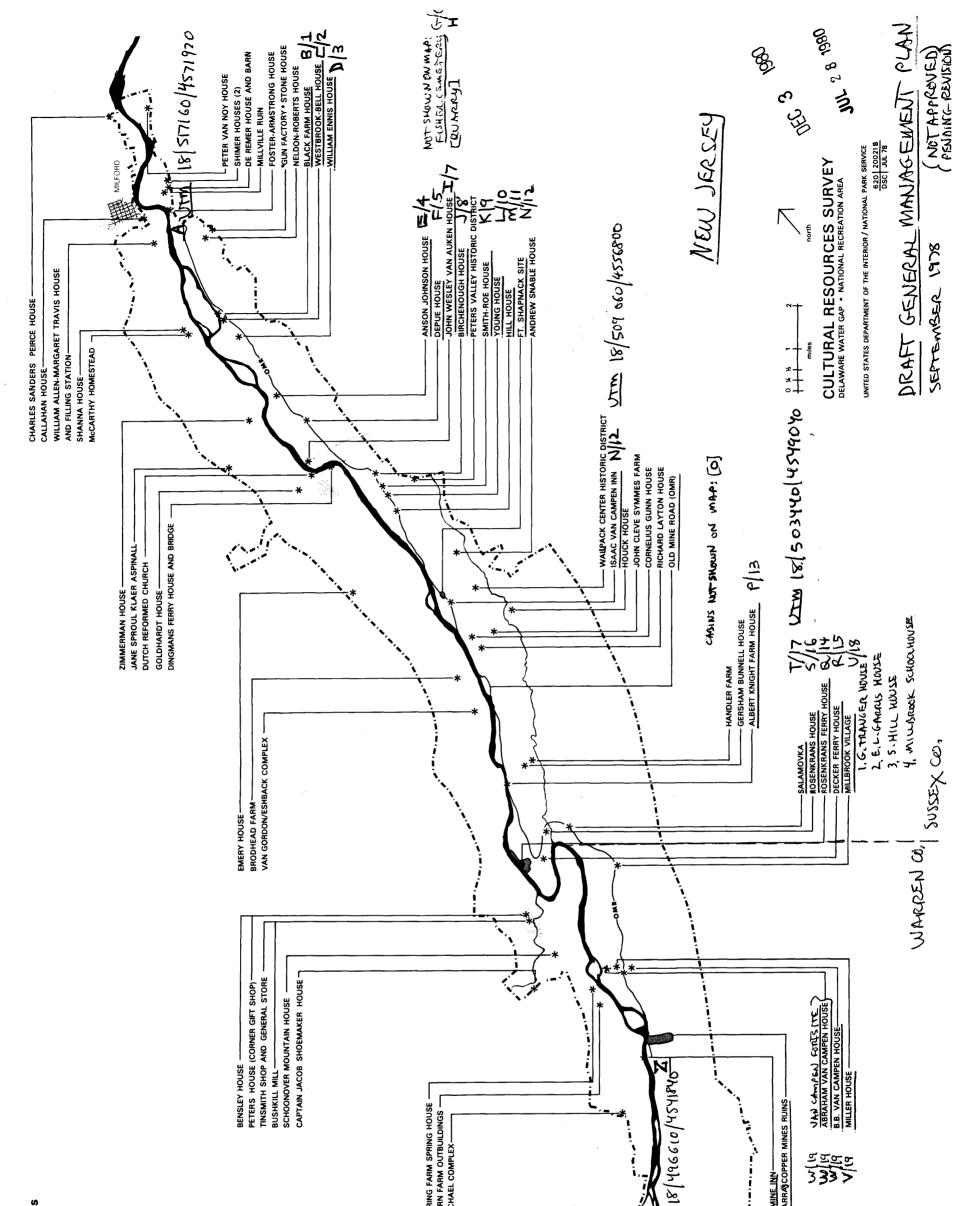
PAGE

SKETCH MAP

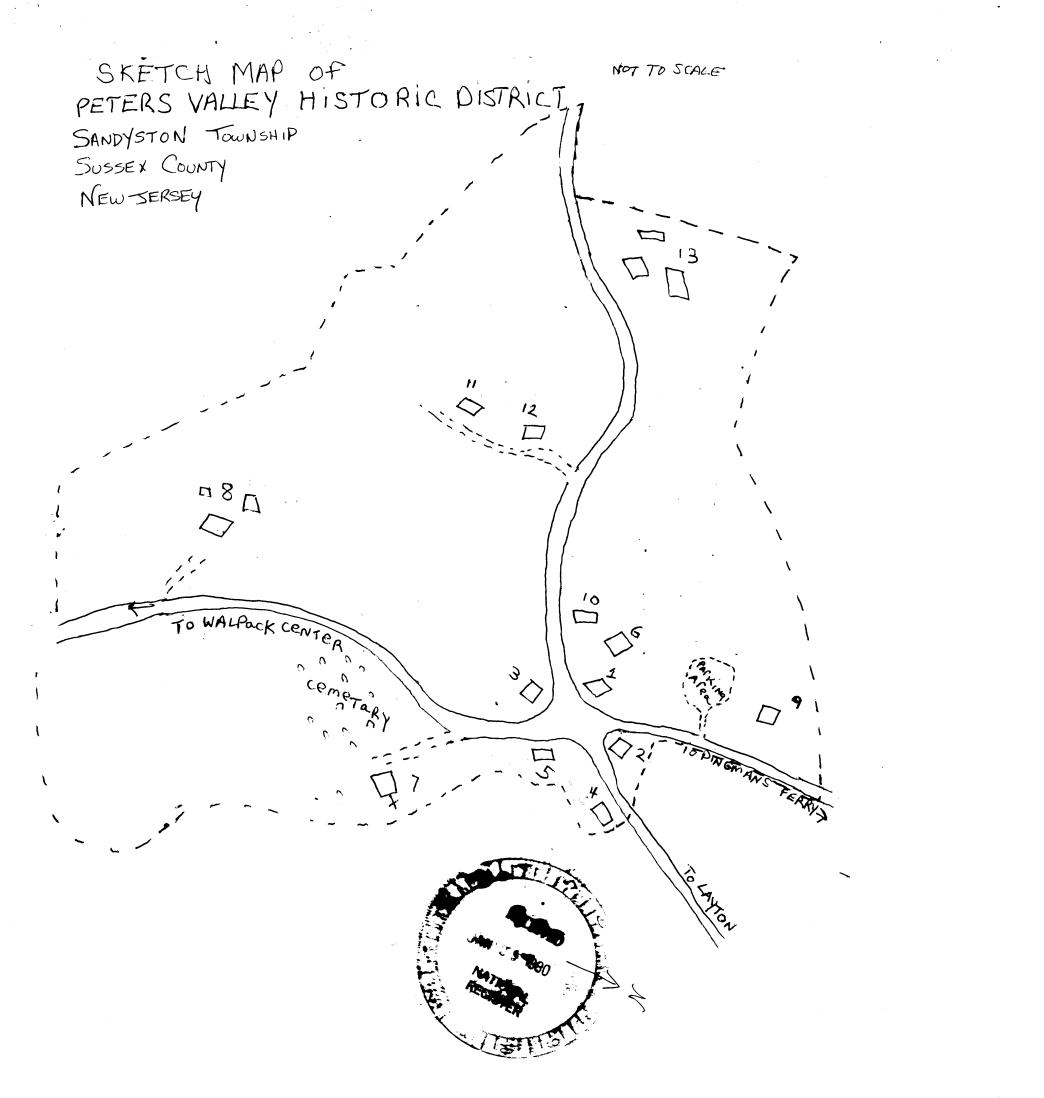
PETERS VALLEY HISTORIC DISTRICT

- 1. Peters Valley Store
- 2. Old Dutch Reformed Church*
- 3. Doremus House *
- 4. McVoy House *
- 5. Angermann House *
- 6. Greek Revival House *
- 7. Dutch Reformed Church*
- 8. Valley Brook Farm *
- 9. Upper Treible House
- 10. Lower Treible House *
- 11. Mitchell House *
- 12. Robert Stoll House *
- 13. Hilltop Farm *

*Photographs included with nomination




FAUCETT HARRY'S FARM MILER FIELD BRODHEAD-HELLER ZIMMERNAN PAHAQUARAN BESLER MINISINK ZIENDT	PENNSYLVANIA	COLD SPRIN JOHN MICH.	EAT STROUDSBURG	TOTTS GAP COMPLEX



`



PETERS VALLEY STORE; PETERS VALLEY MISTORIC DISTRICT View from south 3/77 Wayne K. Bodle. Negative at DWGNRA Headquarters, Bushkill, Pa. Photograph # 1 JAN 2 9 1980



REFURME CHURCH: PETERS VALLEY HISTORIC DISTRICT View from west. 3/77 Wayne K. Bodle. Negative at DWGNRA Headquarters, Bushkill, Photograph # 2AN 29

Peters Valley Historic District Sussex County, NJ

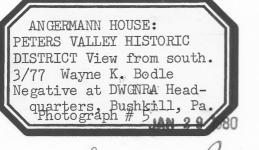


DOREMUS HOUSE; PETERS VALLEY HISTORIC DISTRICT View from northeast. 3/77 Wayne K. Bodle. Negative at DWGNRA Headquarters, Bushkill, Pa. 155EX Con, Photograph # 3 JAN 2 9 1980



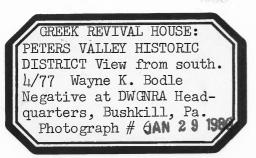
McVoy House PETERS VALLEY HISTORIC DISTRICT View from west. 3/77 Wayne K. Bodle Negative at DWGNRA Headquarters, Bushkill, Pa. Photograph # LAN 29





FEB 2 9 1980





FEB 2.9 Igar



PH TERS VALLEY DUTCH REFORMED CHURCH; PETERS VALLEY HISTORIC DISTRICT View from southwest. 3/77 Wayne K. Bodle. Negative at DWGNRA Headquarters, Bushkill, Pennsylvan Photograph #



FFR 29 1980 VALLEY BROOK FARM, JAN 2 MAIN HOUSE): PETERS VALLEY 1980 HISTORIC DISTRICT View from south south. 4/77 Wayne K. Bodle Negative a DWGNRA Headquarters, Bushkill, Pa. Photo. # 8



FEB 291 1980 OWER TREIBLE HOUSE: PETERS VALLEY HISTORIC DISTRICT View from north-east. 4/77 Wayne K. Bodle Negative at DWGNRA Head-quarters, Bushkill, Pa. Photograph # 9 AN 29



FEB 2 9 1980

MITCHELL AND STOLL HOUSES: PETERS VALLEY ISTORIC DISTRICT View from east. 4/77 Wayne K. Bodle Negative at DWGNRA Headquarters, Bushkill, Photograph # 10 JAN 2



HILLTOP FARMHOUSE: PETERS VALLEY HISTORIC DISTRICT View from south. 4/77 Wayne K. Bodle Negative at DWGNRA Headquarters, Bushkill, Pa. Photograph # 11

JAN 2 9 1980 (County

FEB 29 1980



FED 20 in Non-Historic Modern House: PETERS VALLEY HIST-ORIC DISTRICT 4/77 Wayne K. Bodle Negative at DWGNRA Headquarters. Bushkill, Pennsylvania Photograph # 12 JAN 2 9 1980 sent Co



FEB 2 9 1980 General View: PETERS VALLEY HISTORIC DISTRICT 3/77 Wayne K. Bodle Negative at DWGNRA Headquarters, Bushkill, Pa. Photograph # 13 JAN 29 1980 ssent County



Peters Valley Blacksmith shop. Non-historic building: PETERS VALLEY HISTORIC DISTRICT 4/77 Wayne K. Bodle Negative at DWGNRA Headquarters, Bushkill, Pg Photograph # 14 JAN 2 9 1980 ssent County



FFB 2 9 1980

General View: PETERS VALLEY HISTORIC DISTRICT Church and Cemetary. 3/77 Wayne K. Bodle Negative at DWGNRA Headquarters, Bushkill, Pa. JAN 29 Photograph # 15