

Free Shuttle Buses

Shuttle Bus Information

Hours of Operation

The Village, Kaibab/Rim, and Hermits Rest Route shuttle buses run every 10–15 minutes during the day. They run approximately every 30 minutes beginning the hour before sunrise and ending the hour after sunset. The Tusayan Route shuttle bus runs every 20 minutes starting at 8 am at IMAX and ends at 9:45 pm.

Bus Rules

- 1. No eating or open drink containers.
- 2. No pets. ADA-approved service animals only.
- 3. Accommodates wheelchairs 30 inches (76 cm) wide by 48 inches (121 cm) long; larger chairs do not fit on buses.
- . Collapse strollers before entering the shuttle bus. No oversized or jogging strollers. Remove baby-back carriers when seated.
- . Shuttle buses can accommodate two or three bicycles but not tag alongs, baby trailers, or children's bicycles with wheels less than 16 inches (41 cm). Riders must load and unload their bicycles.
- Shuttle buses only stop at designated bus stops.

liking Information

Many believe they are strong hikers and a hike into the canyon is easy. Know your limits.

Before hiking into the canyon please seek advice from a park ranger. Ask for a hiking brochure at visitor contact stations. More in-depth information about specific trails, conditions, and smart hiking practices can be found at the Backcountry Information Center.

Hermits Rest Route (Red) Village Route (Blue)

March 1 to November 30 **Village Route** Overlook Maricopa Point Powell Point Hopi Point Mohave Point The Abyss Monument Creek Vista

Year-round West- East-



Kaibab/Rim Route (Orange) Year-round

Stop	bound	bound	Tucave
Grand Canyon Visitor Center	•		Tusaya Early sp
Mather Point			Stop
Yavapai Geology			Grand Visitor
Museum Grand Canyon			IMAX/F Stage S
Visitor Center	•	•	Best W
South Kaibab Trailhead		•	Grand Squire
Yaki Point		•	Grand
Pipe Creek Vista		•	Big E St
Grand Canyon Visitor Center		• +	Grand Visitor

West- East-

(an Route (Purnle)

Grand Canyon Visitor Center	•	Early spring to fall		
Mather Point	•	Stop	South- bound	North- bound
Yavapai Geology		Grand Canyon Visitor Center	•	
Museum		IMAX/R.P.'s		
Grand Canyon	• 🔻 •	Stage Stop	10.00	
/isitor Center		Best Western		
South Kaibab Trailhead	•	Grand Canyon Squire Inn	• 4	
Yaki Point	•	Grand Hotel		•
Pipe Creek Vista	•	Big E Steak- house & Saloon		•
Grand Canyon Visitor Center	•	Grand Canyon Visitor Center		• \

Visitor Center

Distances

South Kaibab Trailhead to Pipe Creek Vista	0.9mi	1.4km	and more! Look for programs for children ages 6–14 during summer. Check visitor centers or go.nps.gov/gc_programs.		
Pipe Creek Vista to Mather Point	1.4mi	2.3km			
Mather Point to Yavapai Point	0.7mi	1.1km	Protect the Park, Prote	ect Yourself	
Yavapai Point (Trail of Time) to Verkamp's	1.4mi	2.3km	Beat the Heat! Use free water	Stay behind railings and away	
Verkamp's to Bright Angel Trailhead	0.5mi	0.8km	filling stations, wear sunblock, and	from cliffs. Hold on to children.	
Bright Angel Trailhead to Trailview Overlook	0.5mi	0.8km	rest in the shade. The South Rim's high elevation and dry climate may	Do not back up without looking around.	
Trailview Overlook to Maricopa Point	0.7mi	1.1km	adversely affect you.	Leave what you find: rocks,	
Maricopa Point to Powell Point	0.5mi	0.8km	When Thunder Roars, Go	plants, artifacts, wood.	
Powell Point to Hopi Point	0.3mi	0.5km	Indoors! Stay away from exposed areas. Seek shelter in a building	Please use recycling and trash	
Hopi Point to Mohave Point	1.0mi	1.6km	or vehicle. Do not go under a	receptacles.	
Mohave Point to The Abyss	1.1mi	1.8km	tree. Be prepared for any type	Write a postcard, not graffiti.	
The Abyss to Monument Creek Vista	1.0mi	1.6km	of weather: rain, snow, wind, or sun. In winter, trails and walkways	Flying unmanned aircraft	
Monument Creek Vista to Pima Point	1.8mi	2.9km	may be icy. Wear over-the-shoe	(drones) is illegal.	
Pima Point to Hermits Rest	1.0mi	1.6km	traction devices. Road and weather conditions: 928-638-7496.	Leashed pets are allowed on Rim and Greenway trails, but	
Total distance	12.8mi	20.6km	Keep Wildlife Wild! For your	not below the rim, in buildings,	

Greenway Trail & It Leashed Pets Allowed South Kaibab Trailhead to Pipe Creek Vista

or Center	1.5mi	2.5km	Emergencies call 911
nd Canyon Visitor Center to Market Plaza	0.9mi	1.4km	Emergencies can 511
ket Plaza to Village	1.0mi	1.6km	Advice to Enjoy Grand Canyon
ge to Hermit Road	0.6mi	1.0km	Ride the Free Shuttle Buses!
ument Creek Vista to Pima Point	1.8mi	2.9km	Arrive every 10–15 minutes
nd Canyon Visitor Center to Trailer Village	0.7mi	1.2km	• Four bus routes: Kaibab/Rim Route (orange), Village Route
nd Canyon Visitor Center to her Campground	1.2mi	2.0km	(blue), Hermits Rest Route (red), Tusayan Route (purple)
nd Canyon Visitor Center to Tusayan	6.6mi	10.6km	Nalk the Rim Trail 1–1.5 miles (1.6–2.4 km) Pide the Keileh (Vie Beste (2.4 km))

Road

U 🗪			
d Canyon Visitor Center to:			I have a half day. What should I do?
ert View	22.0mi	35.4km	 Walk along the Rim Trail between and the Village (2.5 mi/4 km) one
ket Plaza	0.9mi	1.4km	• Ride the Hermits Rest Route (red).
yan	6.7mi	10.8km	morning to avoid crowds.
ge	2.1mi	3.4km	Drive to Desert View Watchtower
ge to:			I have a full day. What should I do?
nd Canyon Visitor Center	2.1mi	3.4km	 Attend free park ranger programs
nits Rest	7.4mi	11.9km	 Visit free park museums and visito
ket Plaza	1.4mi	2.3km	Hike into Grand Canyon (go to a v
yan	6.3mi	10.1km	

Rim Trail & Leashed Pets Allowed

South Raibab Haillieda to Lipe creek vista	0.51111	
Pipe Creek Vista to Mather Point	1.4mi	2.3km
Mather Point to Yavapai Point	0.7mi	1.1km
Yavapai Point (Trail of Time) to Verkamp's	1.4mi	2.3km
Verkamp's to Bright Angel Trailhead	0.5mi	0.8km
Bright Angel Trailhead to Trailview Overlook	0.5mi	0.8km
Trailview Overlook to Maricopa Point	0.7mi	1.1km
Maricopa Point to Powell Point	0.5mi	0.8km
Powell Point to Hopi Point	0.3mi	0.5km
Hopi Point to Mohave Point	1.0mi	1.6km
Mohave Point to The Abyss	1.1mi	1.8km
The Abyss to Monument Creek Vista	1.0mi	1.6km
Monument Creek Vista to Pima Point	1.8mi	2.9km
Pima Point to Hermits Rest	1.0mi	1.6km
Total distance	12.8mi	20.6km

Creek Vista to Grand Canyon			
or Center	1.5mi	2.5km	
d Canyon Visitor Center to Market Plaza	0.9mi	1.4km	
et Plaza to Village	1.0mi	1.6km	A
ge to Hermit Road	0.6mi	1.0km	Ric
ument Creek Vista to Pima Point	1.8mi	2.9km	
d Canyon Visitor Center to Trailer Village	0.7mi	1.2km	
d Canyon Visitor Center to er Campground	1.2mi	2.0km	
d Canyon Visitor Center to Tusayan	6.6mi	10.6km	I h
	The state of the s		

•	Walk the Rim Trail 1–1.5 miles (1.6–2.4 km)
	Ride the Kaihah/Rim Route (orange)

Ride the Kaibab/Rim Route (orange)

• Walk along the Rim Trail between Grand Canyon Visitor Center

safety and theirs, please: Keep a

distance of two bus lengths, do

not give water or food, and drive

and the Village (2.5 mi/4 km) one way • Ride the Hermits Rest Route (red). Tip: ride this shuttle in the

morning to avoid crowds.

Free, Daily Park Ranger Programs

Join a park ranger for free, daily walks, talks, hikes, demonstrations, and

or on shuttle buses. These limits

do not apply to ADA-approved

service animals. Check in at the

you plan to hike in the canyon.

Backcountry Information Center if

evening programs. Learn about geology, fossils, plants, animals, people,

and more! Look for programs for children ages 6–14 during summer.

have a full day. What should I do?

- Attend free park ranger programs
- Visit free park museums and visitor centers
- Hike into Grand Canyon (go to a visitor center for information)

printed on 100% recycled paper 0519

Village Services and Facilities

\$\$ Food \$15 to \$24.99 Open daily; call or check go.nps.gov/gc_hours for specific hours. \$\$\$ Food \$25 and up

Parking Near Shuttle Bus Stops

Backcountry Information Center Lot D; auto parking in north lot; RV and trailer parking in south lot; fills by 2 pm

Grand Canyon Visitor Center Lot 1 offers auto, RV, and trailer parking; autos only in Lot 2, Lot 3, and Lot 4; lots fill by 11 am

Market Plaza Lot B: autos and RVs; fills by noon

Park Headquarters Lot A; vehicles less than 22 feet (6.7 m) only;

Village Lot C; autos only; extremely limited parking for autos throughout Village; fills by 2 pm

Yavapai Geology Museum Small lot with auto parking

Restrooms and Drinking Water

Find restrooms and drinking water in all visitor contact stations, hotels. campgrounds, Canyon Village Market & Deli, and at the South Kaibab and Bright Angel trailheads.

Visitor Contact Stations

Backcountry Information Center Information, hiking maps, overnight backcountry permits; 928-638-7875

Grand Canyon Visitor Center Information, exhibits, theater, passport stamp, free local phone calls: 928-638-7888

Park Headquarters Information, park passes, passport stamp, public computers, research library: 928-638-7888

Park Store at the Visitor Center Information, passport stamp; 928-638-7145

Kolb Studio Information, exhibits, passport stamp; 928-638-2771

Verkamp's Visitor Center Information, exhibits, passport stamp;

Yavapai Geology Museum Information, exhibits, passport stamp; 928-638-7890

Coffee Shop

Bright Angel Bicycles & Café at Mather Point Espresso bar;

Bright Angel Lodge Morning only; 928-638-2631

Yavapai Lodge Morning only; 928-638-4001

Bright Angel Lodge 928-638-2631

El Tovar Hotel 928-638-2631

Maswik Lodge 928-638-2631

Yavapai Lodge 928-638-4001

breakfast burritos: 928-638-3055

Arizona cuisine—breakfast, burgers, sandwiches, salads, entrees; ice cream fountain (seasonal): 928-638-2631

Canyon Village Market & Deli "General Store" 5 Breakfast sandwiches and burritos, sandwiches, salads, pizza; 928-638-2262

928-638-2631

or Kachina Lodge, check in at El Toyar Hotel, and for Thunderbird Lodge theck in at Bright Angel Lodge: same-day reservations, 928-638-2631; advance reservations, 888-297-2757

Mather Campground Year-round tent and RV camping—maximum

leashed pets ok; 928-638-1006

Camper Services Laundry, showers, dump station, pay phone; 928-638-635

Services

ATM Bright Angel Lodge, Chase Bank, El Tovar Hotel, Maswik Lodge

Canyon Village Market & Deli "General Store" Groceries, camping supplies, gear rental

Chase Bank Foreign currency exchange for members only; 928-638-2437

Clinic Urgent care and first aid services; walk-ins welcome; 928-638-2551

Fuel available in Tusavan and at Desert View

rates available: 928-638-0534

Bright Angel Bicycles & Café at Mather Point \$ Prepackaged sandwiches,

Bright Angel Lodge \$-\$\$ Two restaurants—one casual dining and one

\$ Food \$14.99 and less

El Tovar Hotel \$-\$\$\$ Breakfast; tapas, soups, salads; fine dining;

Hermits Rest 5 Prepackaged sandwiches, cookies, ice cream, trail mix;

Maswik Lodge 5 Food Court, pizza pub; 928-638-2631

Yavapai Lodge \$-\$\$ Pizza, salads, sandwiches, and BBQ: 928-638-4001

Bright Angel Lodge, El Tovar Hotel, Maswik Lodge;

Yavapai Lodge Reservations, 877-404-4611

Phantom Ranch Meals, hiker dormitory, and cabin space at bottom of the canyon, Next-day reservations, 928-638-3283; advance reservations, 888-297-2757

30 feet (9 m), no hookups, leashed pets ok; reservations, 877-444-6777

Trailer Village Year-round RV camping—maximum 50 feet (15 m), hookups,

Yavapai Lodge 928-638-4001

Ask for a hiking brochure at visitor contact stations.

1½-Mile Resthouse, 3-Mile Resthouse, and Indian Garden

hikes down to Ooh Aah Point, Cedar Ridge, and Skeleton Point

Bright Angel Trailhead Access to steep trail with day hikes down to

South Kaibab Trailhead Access to steep trail with no water or shade for day

Trailheads

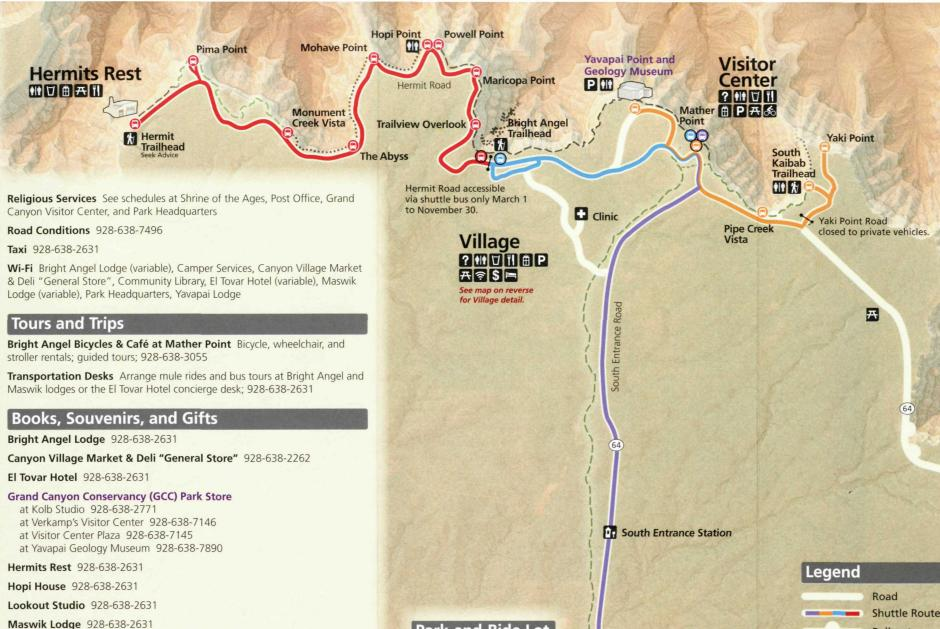
Garage Emergency repairs, tow service; 928-638-2631

Kennel Dogs and cats; proof of vaccinations required; day and overnight

Lost and Found 928-638-7798 and 928-638-2631 and 928-638-4001

Post Office Mail, stamps; pay phone; 928-638-2512

Desert View Area Services and Facilities Open daily; call or check go.nps.gov/gc_hours for specific hours.

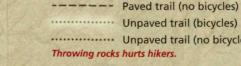


Park-and-Ride Lot

Early spring to fall: park here,

purchase your pass, and ride the Tusayan Route (purple) shuttle bus to Grand Canyon Visitor Center.

Tusayan PINAA



····· Unpaved trail (no bicycles) Throwing rocks hurts hikers.

-- Paved Greenway Trail (bicycles)

2 Kilometers

Unpaved trail (bicycles)

Viewpoints Desert View Drive viewpoints have small lots for vehicles less

Restrooms and Drinking Water

Find restrooms and drinking water at the Desert View parking lot, Desert View Campground, Desert View Market & Deli, and Tusavan Museum and Ruin (water in summer only at Tusayan Museum and Ruin). Find vault toilets at Grandview Point and Buggeln Picnic Area

Tusavan Museum and Ruin Small lot for vehicles less than 22 feet (6.7 m)

Visitor Contact Stations

Parking—No Shuttle Bus

Desert View Auto, RV, and trailer parking

than 22 feet (6.7 m)

Desert View Watchtower Information, Hopi murals, cultural demonstrators passport stamp. Tower stairs close 30 minutes before the building closes: 928-638-8960

Tusavan Museum and Ruin Information, cultural history exhibits, short trail to ancestral Puebloan village, passport stamp; 928-638-7652

Desert View Market & Deli 5 Breakfast sandwiches and burritos, sandwiches, salads, hot dogs; 928-638-2393

Services

Buggeln

Desert View Market & Deli ATM, groceries; 928-638-2393

Desert View Gas Station Diesel and unleaded fuel: 928-638-2360

Desert View Market & Deli 928-638-2393

Desert View Trading Post 928-638-3150

Grand Canyon Conservancy Park Store

Moran Point

at Tusayan Museum and Ruin 928-638-7652

Desert View Trading Post S Coffee and ice cream; 928-638-3150

Desert View Campground Open mid-April to mid-October for first-come, first-served tent and RV camping—maximum 30 feet (9 m), no hookups, leashed pets ok: 928-638-7888

Books, Souvenirs, and Gifts

at Desert View Watchtower 928-638-8960



Grand Canyon National Park

Information

Grand Canyon National Park PO Box 129 Grand Canyon, AZ 86023-0129 USA

Park Headquarters 928-638-7888

Website nps.gov/grca

Grand Canyon

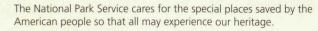
Conservancy











American people so that all may experience our heritage.

world, Grand Canyon offers visitors incomparable vistas.

Tusayan Museum

Located in northern Arizona, this World Heritage Site encompasses

277 miles (446 km) of the Colorado River and adjacent uplands.

One of the most spectacular examples of erosion anywhere in the

The Pocket Map is published by Grand Canyon National Park with

support from your entrance fees. It is available in French, German,

Guide is also available. Ask in visitor centers for a hiking brochure.

Spanish, Italian, Japanese, Chinese, and Korean. An Accessibility

grandcanyon.org

bikegrandcanyon.com visitgrandcanyon.com

Delaware North

grandcanyonlodges.com

Xanterra South Rim L.L.C.

Desert View

To Cameron 33mi (53km)

To North Rim 188mi (303km)